PICES-2012 Annual Meeting October 12-21 2012, Hiroshima, Japan

Time variations of large amplitude nearinertial internal waves induced by typhoon observed around the Tango Peninsula, Japan

Keiichi <u>Yamazaki^{1,2}</u>, Yujiro Kitade², Yosuke Igeta¹ and Tatsuro Watanabe¹

¹ Japan Sea National Fisheries Research Institute, Fisheries Research Agency
 ² Graduate school of Tokyo University of Marine Science and Technology

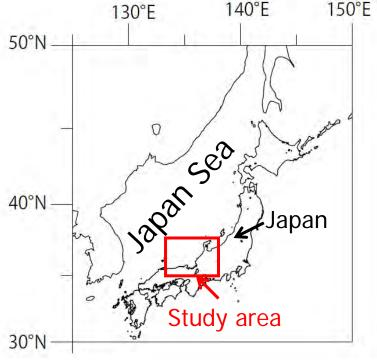
The Japanese coast is the southern boundary of the Japan Sea.
The near inertial internal waves (NIIWs) have characteristics of equatorward propagating.

•The NIIWs can be observed along the Japanese coast of the Japan Sea.

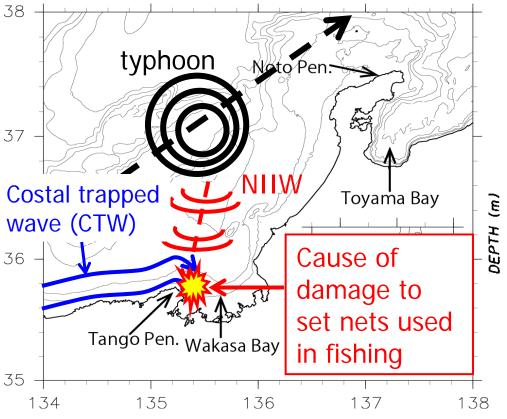
Coastal currents often prevent the shoreward propagation of the NIIWs.

Table of Contents

- Observational results
- <u>Numerical experiment</u>
- Summary and conclusion



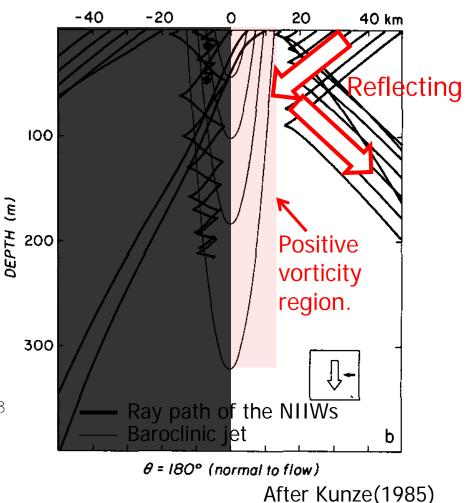
Background



•18-20 hours period fluctuations due to the NIIWs are strengthened along the coast after passage of typhoon.

•The NIIWs energy are trapped at the tip of peninsula because of their topographical scattering (Igeta et al.,2009).

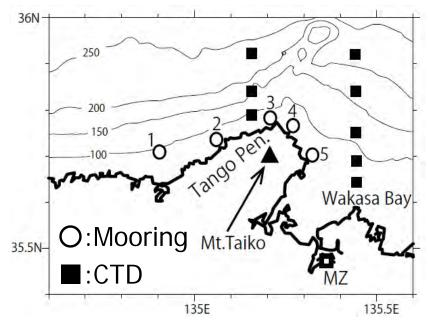
Ray paths for the NIIWs under a baroclinic jet (Kunze 1985)



•Energy of the NIIWs is reflected at the positive vorticity ridge.

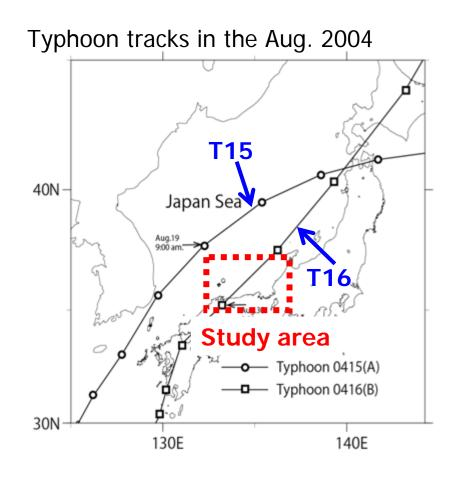
Basic physical mechanism in this work.

Observation



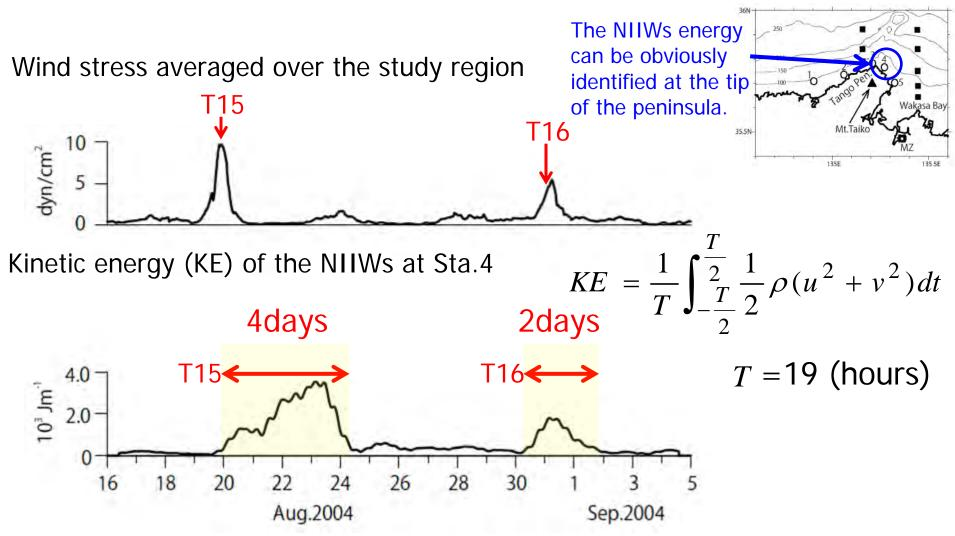
<u>Observation</u> : Current (at a depth of 15m)
<u>Equipment</u>: Electromagnetic current meter
<u>Sampling interval</u> : 10 min.

•<u>Observational period</u>: 1 June - 30 Sep. 2004

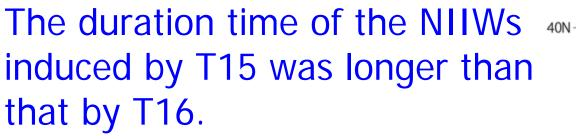


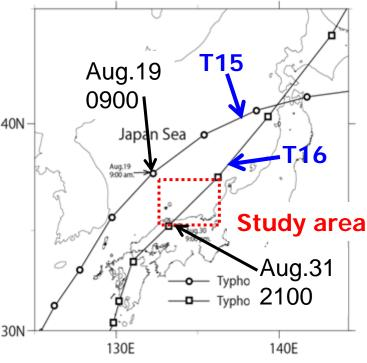
- 1. Extracting behaviors of the NIIWs generated by T15 and T16.
- 2. Examining relation between the NIIWs and the CTWs through comparing the signals of the NIIWs due to T15 and those of T16.

Characteristics of the NIIWs observed at Sta.4



The NIIWs were generated by wind stress of typhoons.
Duration time of KE of the NIIWs was different between T15 and T16.





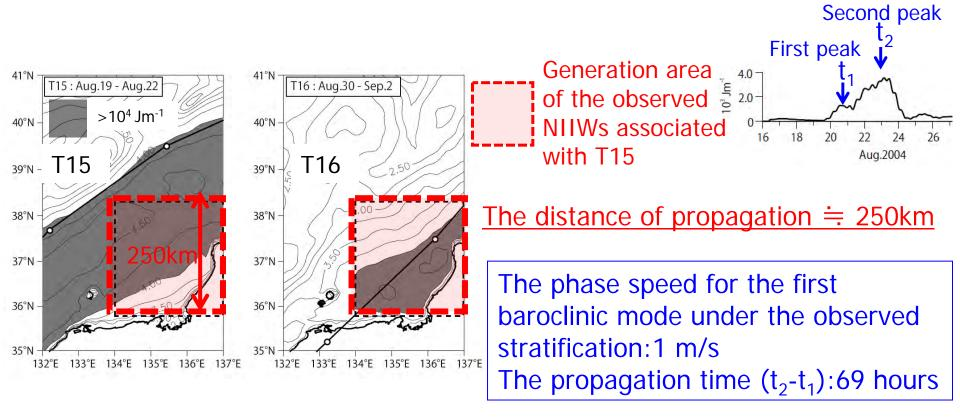
Factors producing the difference in the duration time

(1): Difference of generation area of the NIIWs

(2):Effects of coastal current due to the CTWs

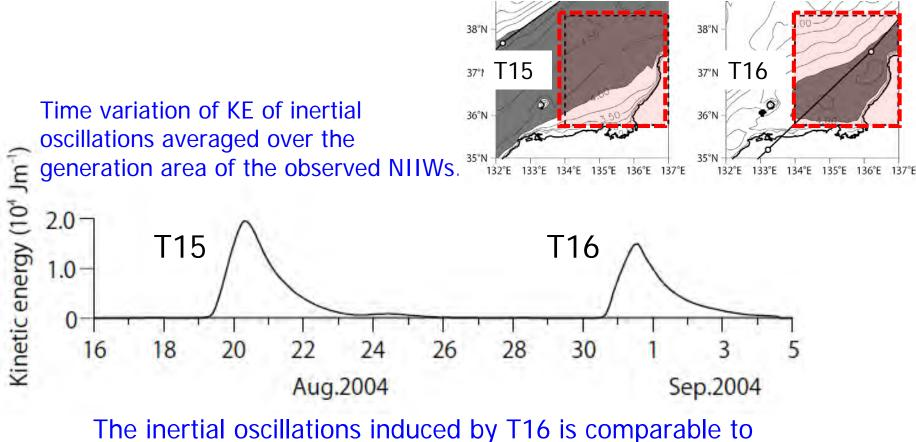
(1): Difference of generation area of the NIIWs 1

Energy flux from wind to inertial oscillation were estimated by slab model (D'Asaro, 1985) using the GPV_MSM wind data and density obtained from CTD observation.



Within the generation area, the energetic region for T16 is comparable to that for T15.

(1): Difference of generation area of the NIIWs 2



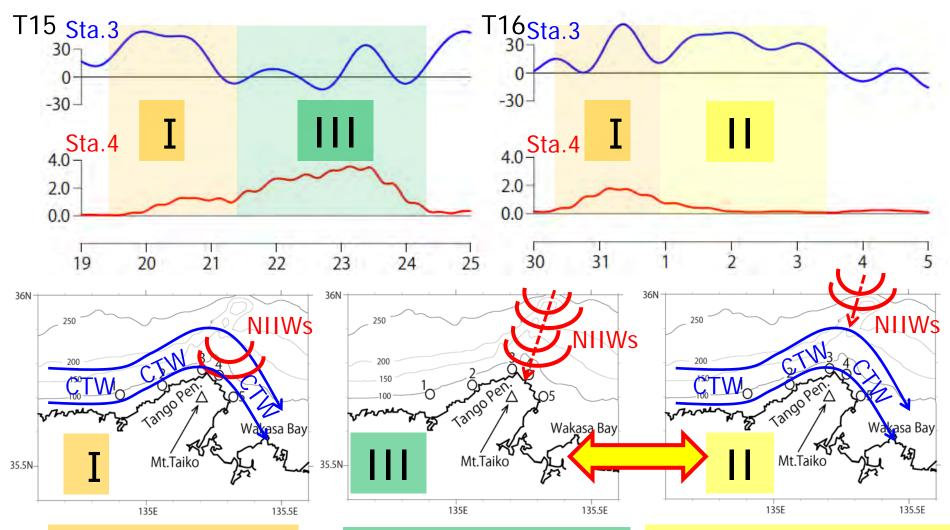
that by T15 in time and space.

It is judged that the difference of generation area of the NIIWs is not the main factor producing of difference in the duration time.

Oki Is.C Sta.2 Sta.3 (2): Effects of coastal current due to the CTWs 1 SakaiMinato a Tangó Pen. 00km 25h low-passed alongshore current at Sta.2 T16 30 T15 30cm s⁻¹ ¹ 25h low-passed alongshore current at Sta.3 ³⁰ ⁻ ⁻ 0 -30 -T15 passed. T16 passed. The peaks delay from Tide killer filtered sea level anomaly SakaiMina west to east. 40 Tajiri Maizuru 20 20 B 5 -20 -20 -40-24 20 23 25 31 19 21 22 30 2 Aug.2004 Aug.2004 Sep.2004

Observed subinertial eastward currents were considered to be caused by coastal-trapped waves (CTWs).

(2): Effects of coastal current due to the CTWs 2



The NIIWs and the CTWs were induced by typhoons simultaneously.

The NIIWs reached to the coastal area because of no interruption by the CTWs. The eastward flows due to the CTWs prevented the NIIWs from propagating toward the coastal zone.

Numerical experiment

<u>Model</u>

•Two layer model

Driving force • Only wind stress

Fujita's typhoon model was adopted

$$\vec{W} = C_1 \vec{V} \exp(-\frac{\pi r}{r_i}) + C_2 \vec{G}$$

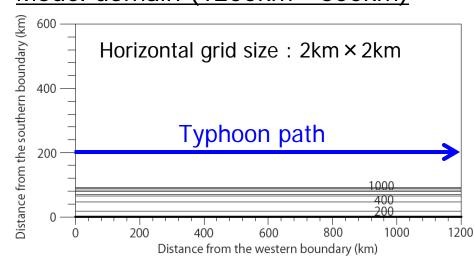
V :Moving speed of typhoon(=40km/h)

- r :Distance from the center of typhoon
- r_i :Typhoon size(=200km)

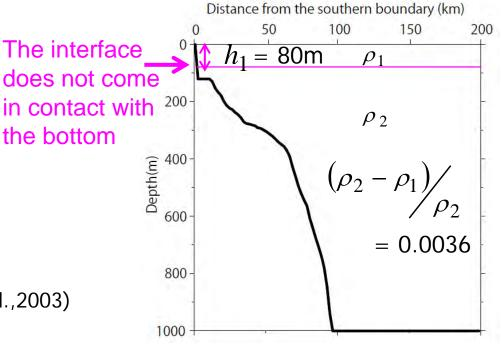
 \vec{G} :Gradient wind field

 C_1, C_2 :Constant (=0.95) (e.g. Igeta et al., 2003)

Model domain (1200km × 600km)



Stratification conditions

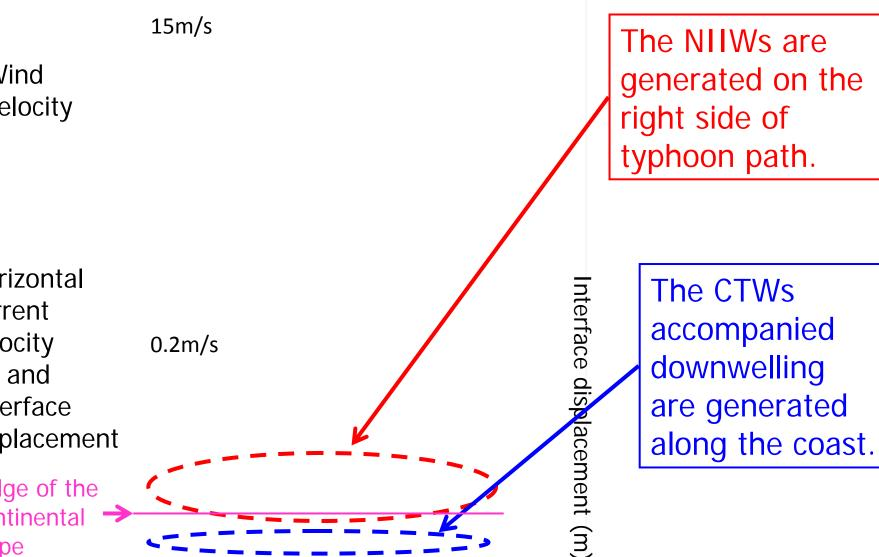


Experimental result

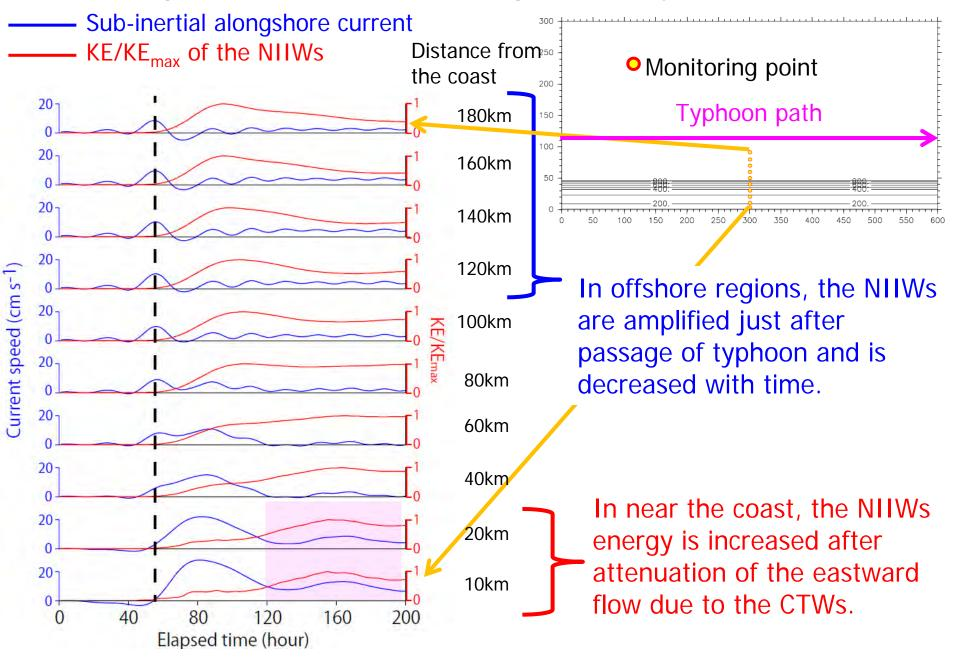
Wind velocity

Horizontal current velocity and Interface displacement

Ridge of the continental slope



Preventing of the NIIWs propagations by the CTWs



Summary and conclusion

<u>Summary</u>

- 1. From mooring observations near the Japanese coast of the Japan Sea, signals of the NIIWs were not identified during strengthening of subinertial eastward flows.
- 2. After weakening of the eastward flows, signals of the NIIWs rapidly appeared in the coastal zone.
- 3. Such subinertial eastward currents are considered to be the CTWs.
- 4. It is judged that the eastward flows due to the CTWs prevent the NIIWs from propagating toward the coastal zone.
- 5. This processes were verified by numerical experiment.

Conclusion

Coastal current due to the CTWs prevents the NIIWs propagation toward the coast.

Thank you !